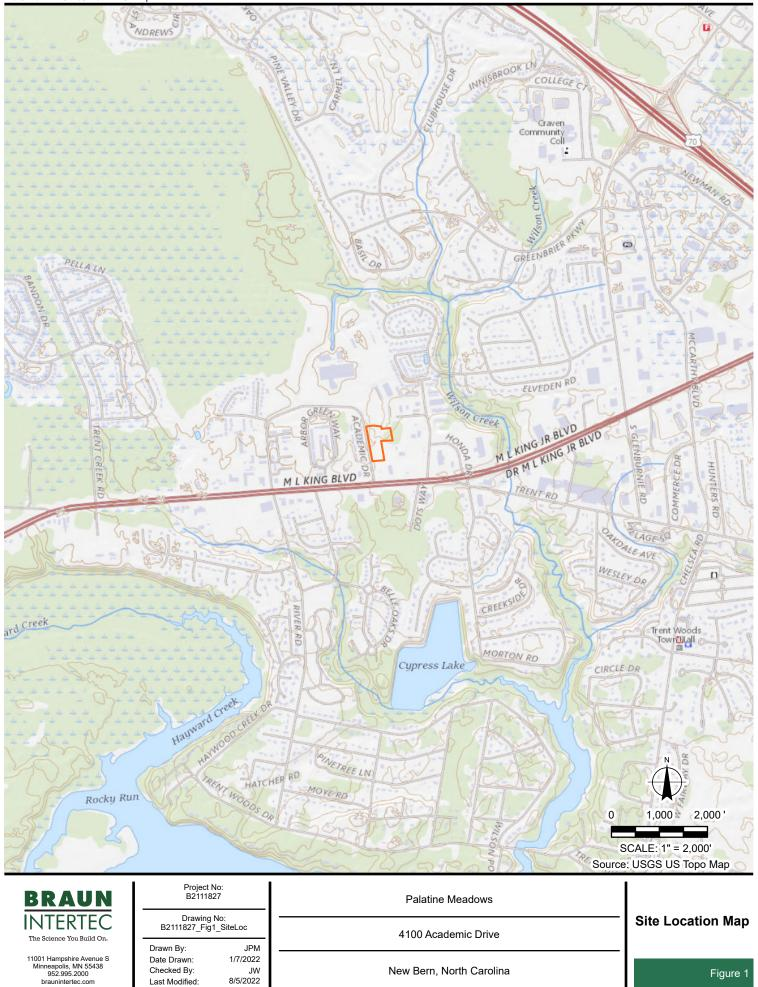
PALATINE MEADOWS

EARLY NOTICE FLOODPLAIN AND WETLANDS MAPS

- Proposed Project Location Maps
- FEMA FIRMettes
- Site Layout with Drainage Ditch Location
- National Wetlands Inventory Maps
- Site Plan showing impacts



New Bern, North Carolina

Checked By:

Last Modified:

JW

8/5/2022





11001 Hampshire Avenue S Minneapolis, MN 55438 952.995.2000 braunintertec.com



Drawing Information

Project No: B2111827

| Drawing No: Fig2_SiteLayout | |
|--|-----------------------|
| Drawn By: Drawn Drawn: Checked By: | JPM 1/7/2022 JW |
| Last Modified: | 8/5/2022 |
| Project Information | |

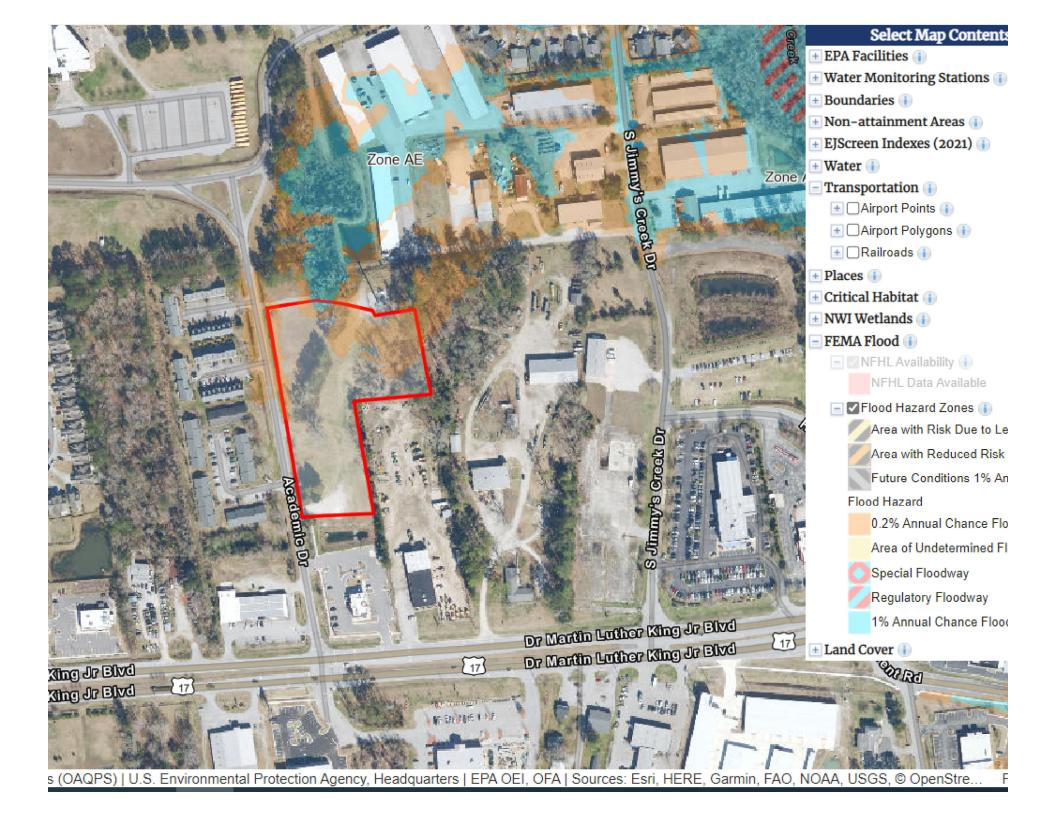
Palatine Meadows

4100 Academic Drive

New Bern, North Carolina

Site Layout

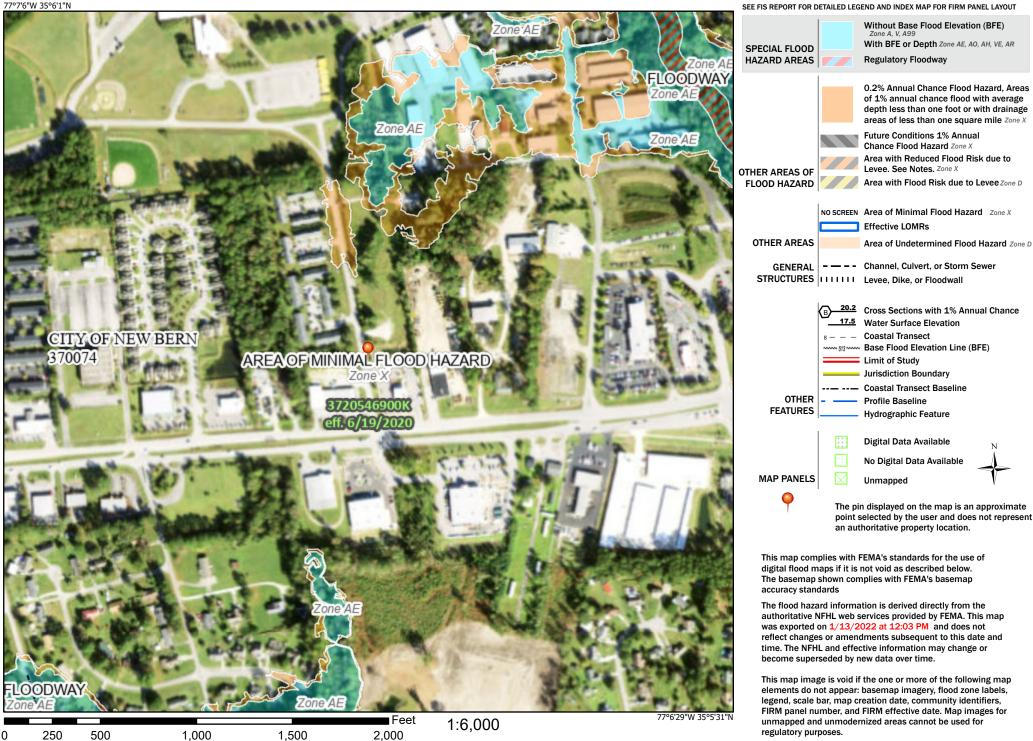
Figure 2



National Flood Hazard Layer FIRMette



Legend



Basemap: USGS National Map: Orthoimagery: Data refreshed October, 2020





Approximate Site Boundary Proposed Stormwater Pond

Floodplain

Wet Section of Ditch

Approximate Outfall Location



11001 Hampshire Avenue S Minneapolis, MN 55438 952.995.2000 braunintertec.com

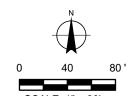


Palatine Meadows

4100 Academic Drive

New Bern, North Carolina

Proposed Project Plan



SCALE: 1" = 80' Image Source: Google Earth Imagery




Palatine Meadows - NWI Wetlands





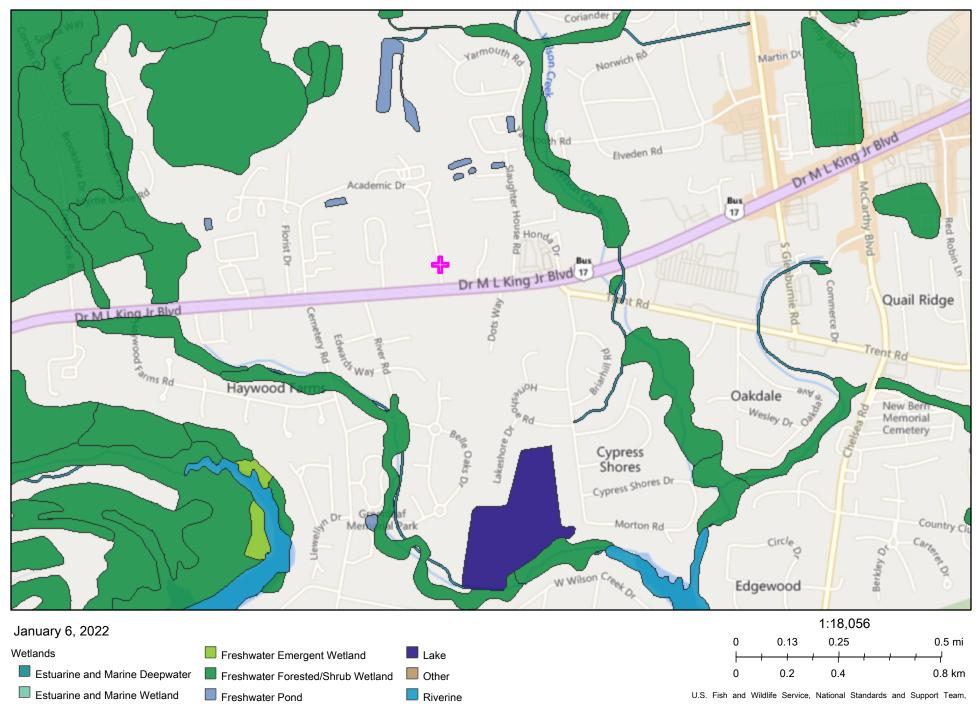
Other

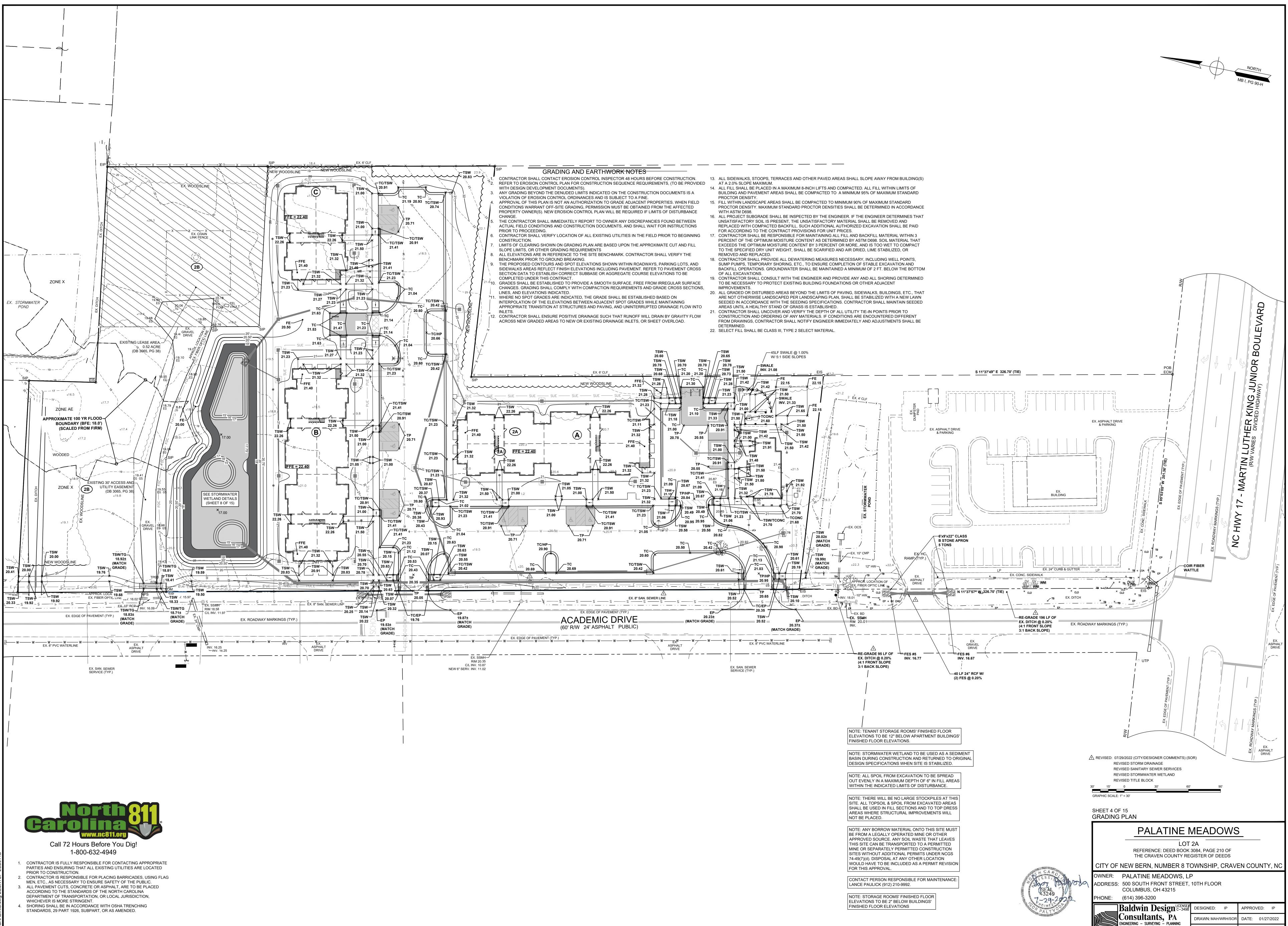
Riverine



U.S. Fish and Wildlife Service, National Standards and Support Team, wetlands_team@fws.gov, NC CGIA, Maxar, Esri Community Maps

National Wetlands Inventory Map





700–D EAST ARLINGTON BOULEVARD GREENVILLE, NC 27858 252.756.1390

CHECKED: IP

SCALE: 1" = 30'